

IN THE DISTRICT COURT OF THE FIFTH JUDICIAL DISTRICT OF THE
STATE OF IDAHO, IN AND FOR THE COUNTY OF TWIN FALLS

In Re CSRBA) PARTIAL DECREE PURSUANT TO I.R.C.P. 54(b)
Case No. 49576) FOR FEDERAL RESERVED
)
) WATER RIGHT NO. 94-09529F

NAME AND ADDRESS: UNITED STATES OF AMERICA ACTING THROUGH
USDA FOREST SERVICE
550 W FORT ST MSC 033
BOISE ID 83724

SOURCE: See Attachment 1, Column A TRIBUTARY: See Attachment 1, Column B

Sources are located on National Forest System Land in the Copper Creek-Lower Little
North Fork Coeur d'Alene River subwatershed (HUC12 170103010604).

QUANTITY: The amount of water necessary to control and suppress forest fires.

PRIORITY DATE: 06/26/1933

POINT OF DIVERSION: See Attachment 1, Columns C through G

PURPOSE AND PERIOD OF USE:

<u>PURPOSE OF USE</u>	<u>PERIOD OF USE</u>
Administrative-Fire Suppression	01/01 - 12/31

PLACE OF USE: National Forests in Idaho and the Kaniksu, Lolo and Kootenai National Forests in
Montana.

See Attachment 2.

OTHER PROVISIONS NECESSARY FOR DEFINITION OR ADMINISTRATION OF THIS WATER RIGHT:

This right is limited to the intermittent diversion and use of water for the purpose
of suppressing wildfires. This water right shall not be used as a basis to prevent
the future appropriation of water.

This partial decree is subject to such general provisions necessary for the
definition of the rights or for the efficient administration of the water rights as
may be ultimately determined by the Court at a point in time no later than the entry
of a final unified decree. Idaho Code § 42-1412(6).

RULE 54(b) CERTIFICATE

With respect to the issues determined by the above partial judgment it is hereby CERTIFIED, in accordance
with Rule 54(b), I.R.C.P., that the court has determined that there is no just reason for delay of the entry of a
final judgment and that the court has and does hereby direct that the above partial judgment is a final judgment
upon which execution may issue and an appeal may be taken as provided by the Idaho Appellate Rules.

Eric J. Wildman
Presiding Judge of the
Coeur d'Alene-Spokane River Adjudication

	A	B	C	D	E	F	G
01	SOURCE NAME	TO TRIBUTARY	TOWNSHIP	RANGE	SECTION	QQ	SURVEY CODE AND NUMBER
02	Unnamed Stream	Little North Fork Coeur d'Alene River	50N	01E	16		
03	Little North Fork Coeur d'Alene River	North Fork Coeur d'Alene River	50N	01E	35	SESE	L 1
04	Bumblebee Creek	Little North Fork Coeur d'Alene River	50N	01E	36	NENE	
05	Unnamed Stream	Bumblebee Creek	50N	01E	36	NENE	
06	Unnamed Stream	Bumblebee Creek	50N	01E	36	NENW	
07	Unnamed Stream	Bumblebee Creek	50N	01E	36	NESE	
08	Bumblebee Creek	Little North Fork Coeur d'Alene River	50N	01E	36	NESW	
09	Bumblebee Creek	Little North Fork Coeur d'Alene River	50N	01E	36	NWNE	
10	Unnamed Stream	Bumblebee Creek	50N	01E	36	NWNE	
11	Unnamed Stream	Little North Fork Coeur d'Alene River	50N	01E	36	NWNW	
12	Bumblebee Creek	Little North Fork Coeur d'Alene River	50N	01E	36	NWSE	
13	Unnamed Stream	Bumblebee Creek	50N	01E	36	NWSE	
14	Unnamed Stream	Little North Fork Coeur d'Alene River	50N	01E	36	NWSW	
15	Unnamed Stream	Bumblebee Creek	50N	01E	36	SENE	
16	Bumblebee Creek	Little North Fork Coeur d'Alene River	50N	01E	36	SESW	L 3
17	Bumblebee Creek	Little North Fork Coeur d'Alene River	50N	01E	36	SWNE	
18	Unnamed Stream	Bumblebee Creek	50N	01E	36	SWNE	
19	Unnamed Stream	Bumblebee Creek	50N	01E	36	SWNE	
20	Unnamed Stream	Little North Fork Coeur d'Alene River	50N	01E	36	SWNW	
21	Unnamed Stream	Little North Fork Coeur d'Alene River	50N	01E	36	SWSE	L 2
22	Little North Fork Coeur d'Alene River	North Fork Coeur d'Alene River	50N	01E	36	SWSW	L 4


Attachment 2
 Place of Use Map Fire Suppression - Water Right No. 94-09529F
 National Forests in Idaho and the Kaniksu, Lolo and Kootenai NF in Montana

Key to Features

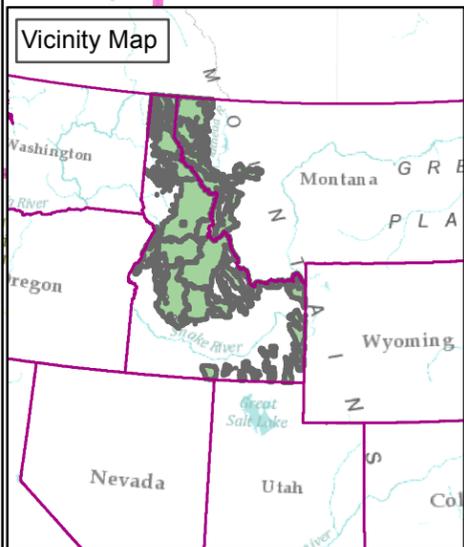
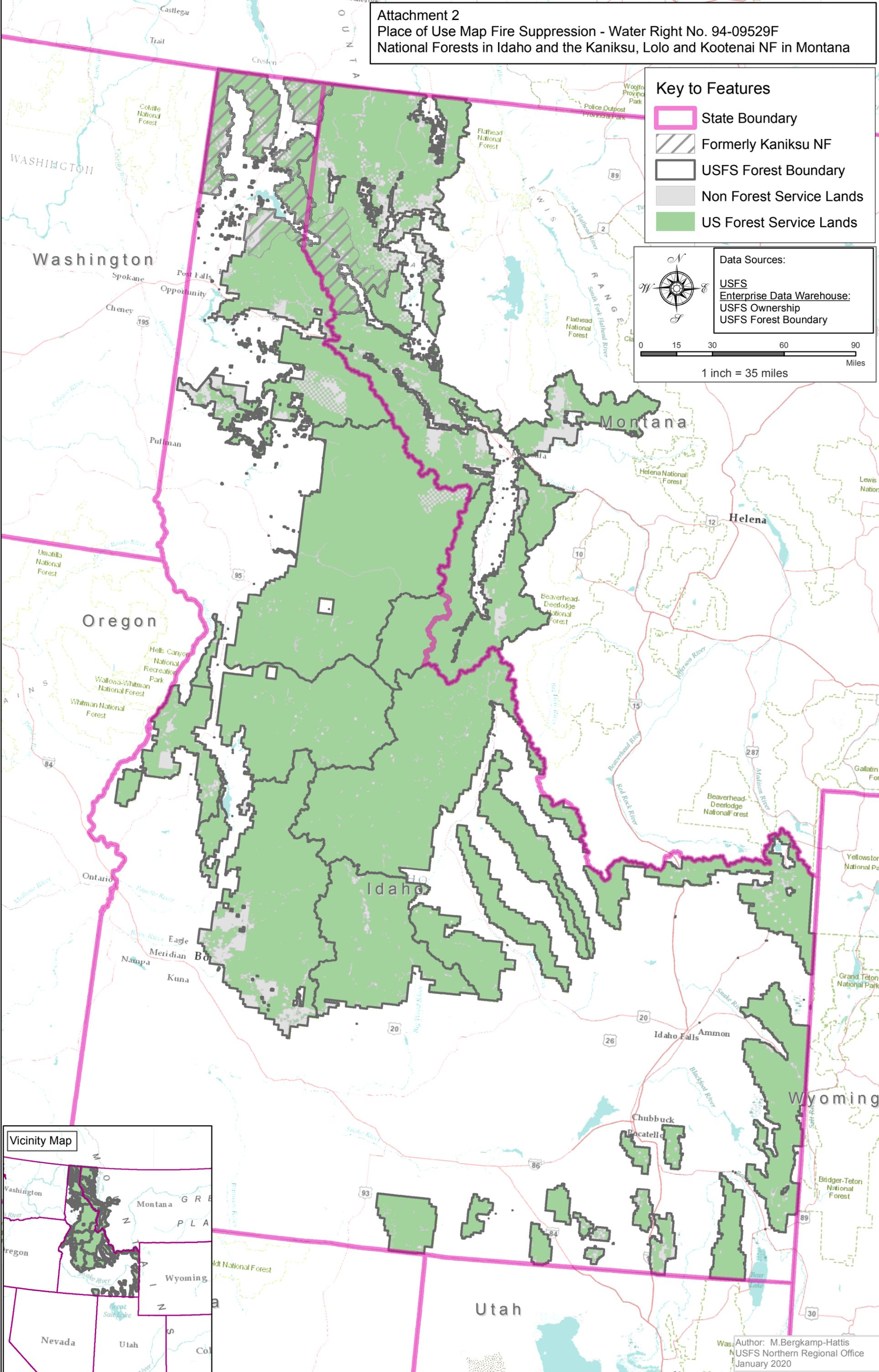
-  State Boundary
-  Formerly Kaniksu NF
-  USFS Forest Boundary
-  Non Forest Service Lands
-  US Forest Service Lands

Data Sources:

- USFS
- Enterprise Data Warehouse:
- USFS Ownership
- USFS Forest Boundary



0 15 30 60 90 Miles
 1 inch = 35 miles



Author: M. Bergkamp-Hattis
 USFS Northern Regional Office
 January 2020